

TEXAS TRANSPORTATION COMMISSION PROJECT REPORT

> TABLE OF CONTENTS 3 REGIONAL MAP >REGIONAL MAP **INTRODUCTION BOARD OF DIRECTO** GEORGETOWN 6 - OPEN TO TRAFFIC 8 183A Toll Phases I & II 1460 **10** 290 Toll Phases I, II & III ROUND ROCK 1431 **12** MoPac Express Lane LEANDER HUTTO **14** 71 Toll Lane 1431 45 **16** 45SW Toll **18** 183 Toll PFLUGERVILLE 20 UNDER CONSTRUCTION ELGIN > 22 183A Phase III 360 **24** 183 North **26** Barton Skyway Ramp Relief 360 WEST LAKE HILLS 28 UNDER STUDY Barton Skyway Ramp Relief **30** MoPac South OAK HILL SPRINGS 32 183A Added Capacity 32 TRAVIS COUNTY PROGRAM 1826 LEGEND Open to Traffic CREEDMOOR Under Constructio Per Texas Administrative Code (TAC) Rule § 26.65(b), this report In Development describes the progress made during 2023 on each Mobility Authority Under Study MUSTANG RIDGE transportation project or system of projects, including the initial project undertaken by the Mobility Authority. 2 CENTRAL TEXAS REGIONAL MOBILITY AUTHORITY 2023 TEXAS TRANSPORTATION COMMISSION PROJECT REPORT 3

ABOUT THE CENTRAL TEXAS REGIONAL MOBILITY AUTHORITY

The Central Texas Regional Mobility Authority (Mobility Authority) is a political subdivision of the State of Texas, created in 2002 to improve the transportation system in Williamson and Travis counties. Our mission is to develop, deliver, operate and maintain high-quality roadways and related transportation solutions.

The Mobility Authority was created by and operates under the Texas Transportation Code, Chapter 370, and is authorized under state law to implement a wide range of transportation systems, including roadways, airports, seaports, and transit services.

The Mobility Authority operates the 183A Toll Road in Williamson County, the 290 Toll Road and the 71 Toll Lane in east Austin, the MoPac Express Lane in central Austin, the 45SW Toll Road in southern Travis and northern Hays counties, and the 183 Toll Road in east Austin. The agency is also constructing the 183A Phase III Project, 183 North Mobility Project, and Barton Skyway Ramp Relief Project.

The agency has the MoPac South Environmental Study and 183A Added Capacity Project under study.

Since the Mobility Authority's inception, the agency has transformed a regional investment of \$670 million into nearly \$2.98 billion in added-capacity infrastructure improvements. About one-half of that investment includes non-tolled improvements such as new and enhanced general-purpose lanes, bicycle and pedestrian improvements, and aesthetic upgrades. Moving forward, we anticipate leveraging an investment by the region to develop \$3.8 billion in infrastructure improvements.

For more information, please visit www.MobilityAuthority.com.

MOBILITY AUTHORITY BOARD OF DIRECTORS

The Mobility Authority Board of Directors is comprised of seven local community volunteers who are responsible for setting policies, identifying priority projects, and ensuring the agency is operated in an efficient, effective, and transparent manner. The Governor appoints the chairman; and the Commissioners Courts for both Travis and Williamson counties each appoint three members to serve on the board.



BOBBY JENKINS Chairman **Gubernatorial Appointee** Sworn in 2019

CENTRAL TEXAS



NIKELLE S. MEADE Vice Chairman Travis County Appointee Sworn in 2012



DAVID SINGLETON Treasurer Williamson County Appointee



Secretary Williamson County Appointee Sworn in 2019



Board Member Travis County Appointee Sworn in 2012



Board Member Williamson County Appointee



Board Member Travis County Appointee Sworn in 2023





The 183A Toll Road, the initial project undertaken by the Mobility Authority, is an 11.6-mile toll road extending northward from RM 620 through Cedar Park and Leander in northwest Williamson County. This greenfield project consists of tolled mainlanes with non-tolled general-purpose lanes at the north end. It also includes a parallel 10-foot-wide, 7-milelong, shared use path for pedestrians and bicyclists with a trailhead at Brushy Creek.

The project was developed and constructed in two phases:

- Phase I (2007): A tolled roadway between RM 620 and RM 1431 with non-tolled generalpurpose lanes from RM 1431 northward to the South Fork San Gabriel River.
- **Phase II (2012):** 5-mile extension of the tolled mainlanes from RM 1431 to Hero Way.

2023 PROGRESS

- During 2023, weekday transactions (through November) on 183A Toll averaged 209,022.
- Small ground mount signage within Phase I & II limits were replaced.
- A safety improvement maintenance project to upgrade the existing metal beam guard fence along 183A Phases I & II was let in summer 2023 and construction began in late 2023.

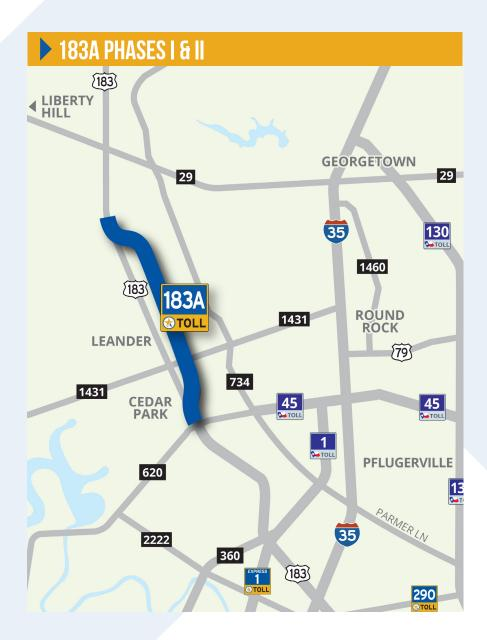
SCHEDULE OF ACTIVITIES ANTICIPATED FOR 2024

• No major activities planned at this time.

FINANCIALS

FUNDING SOURCES & AMOUNTS			
TxDOT/CAMPO:	\$65,000,000		
TIFIA Loan:	\$66,000,000		
Toll Revenue Bonds:	\$200,000,000		
Williamson County:	\$18,000,000		

Total Project Cost:.....\$349,000,000



8 CENTRAL TEXAS REGIONAL MOBILITY AUTHORITY 2023 TEXAS TRANSPORTATION COMMISSION PROJECT REPORT 9



The 290 Toll Road is a 6.2-mile toll road along US 290 from US 183 to SH 130, stretching from Austin into the city of Manor in northeast Travis County. This project upgraded the existing US 290 to a new facility with three tolled mainlanes and three non-tolled generalpurpose lanes in each direction, tripling the previous capacity of the roadway. It also includes three direct connect flyovers at the 290 Toll/SH 130 intersection. A parallel, 10-foot-wide, 6-mile-long shared use path spans the corridor for pedestrian and bicycle travel.

The project was developed and constructed in three phases:

- **Phase I (2012):** Four tolled direct connectors at the US 183/290 Toll interchange.
- Phase II (2014): Three tolled mainlanes and three non-tolled general-purpose lanes in each direction from US 183 to SH 130.
- Phase III (2020-2021): Two tolled and one non-tolled* direct connectors at the 290 Toll/SH 130 interchange.
- * Funded and operated by TxDOT

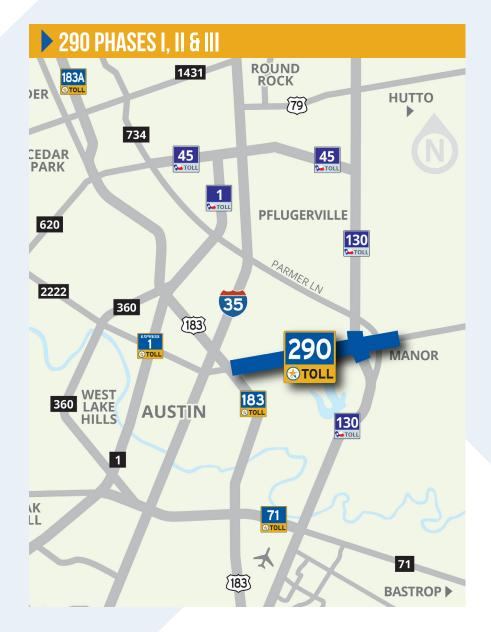
2023 PROGRESS

- During 2023, weekday transactions on 290 Toll (through November) averaged 191,580.
- Miscellaneous punch list work.

SCHEDULE OF ACTIVITIES ANTICIPATED FOR 2024

• No major activities are planned at this time.

FUNDING SOURCES & AMOUNTS		
ARRA Funds:	\$59,500,000	
TxDOT/CAMPO (Category 2):	\$126,700,000	
TxDOT/CAMPO (Category 3):	\$41,100,000	
Toll Revenue Bonds:	\$194,100,000	
Local Agencies:	\$62,900,000	
TIFIA Loan:	\$44,900,000	
Total Project Cost:	\$529,200,000	





The MoPac Express Lane Project added one variably priced express lane in each direction along an 11-mile stretch of MoPac from Cesar Chavez Street in downtown Austin to north of Parmer Lane, all within the existing right-of-way (ROW). The project was fully opened to traffic in 2017.

The project also included 7 miles of sound walls; a collector-distributor road under Steck Avenue; aesthetic enhancements; significant landscaping; bicycle and pedestrian improvements; Permeable Friction Course pavement; and enhanced incident management through the Traffic & Incident Management (TIM) Center.

2023 PROGRESS

- During 2023, the average daily transactions on MoPac (through November) averaged 23,291.
- A landscaping improvement project adjacent to Austin's Memorial Park Cemetery began construction in the spring of 2023 and was completed in summer 2023. Improvements include the planting of trees and installation of an irrigation system.

SCHEDULE OF ACTIVITIES ANTICIPATED FOR 2024

• Tolling equipment will be replaced for use with a new vendor.

FINANCIALS

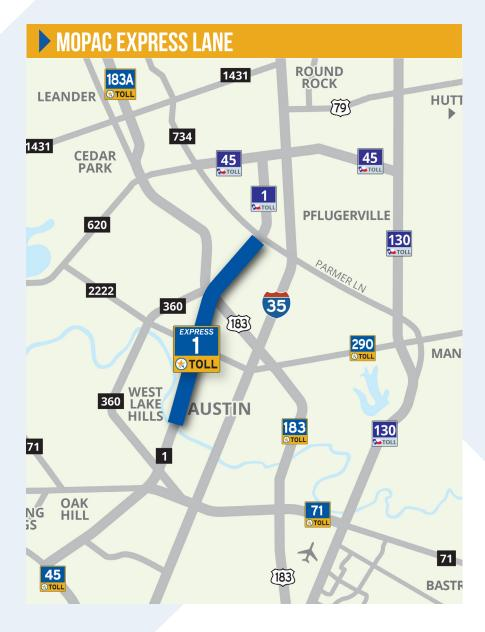
FUNDING SOURCES & AMOUNTS

Local Agencies: \$ 5,500,000

Federal/State:\$199,500,000

Regions Bank Loan:\$25,000,000

Total Project Cost:.....\$230,000,000





The 71 Toll Lane Project added one tolled lane in each direction along a 3.9-mile stretch of SH 71 near Austin-Bergstrom International Airport (AUS) as a bypass route for commuters. The project opened to traffic in February 2017. The Texas Department of Transportation (TxDOT) constructed the facility with support from the Mobility Authority. The project has improved traffic flow, mobility, and safety along the SH 71 corridor.

The project included new bridges over FM 973 and SH 130, ramps between the tolled lanes and the mainlanes of SH 71 and SH 130, widening of Presidential Boulevard and FM 973, and bicycle and pedestrian facility connections along the south side of SH 71. The project is one of several improvements planned to complete a highway upgrade to SH 71 between I-35 and SH 130.

Drivers along the SH 71 corridor are experiencing the time-saving benefits of reliable travel through a congested corridor. The availability of this bypass lane for through-traffic heading to Bastrop and points beyond increases capacity on the non-tolled lanes for drivers traveling to AUS.

2023 PROGRESS

- During 2023, weekday transactions on 71 Toll Lane (through November) averaged 27,874.
- Tolling equipment was replaced for use with a new vendor.
- A signing and marking improvement maintenance project let in November 2022 was completed in August 2023. Project scope included large sign replacements and pavement marking improvements.

SCHEDULE OF ACTIVITIES ANTICIPATED FOR 2024

• No major activities are planned at this time.

FINANCIALS

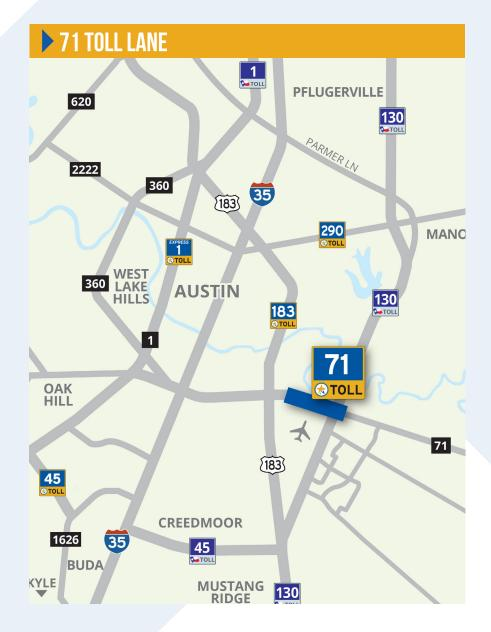
FUNDING SOURCES & AMOUNTS

TxDOT/CAMPO (Category 12):.....\$80,000,000

TxDOT/CAMPO (Category 3):\$60,000,000

Total Project Cost:.....\$140,000,000

*Approximately \$60 million of TxDOT funding will be repaid by the Mobility Authority.





45SW Toll is a 3.6-mile toll road that opened in 2019 with two tolled lanes in each direction connecting MoPac eastward to FM 1626 in Hays County. The roadway is a new alignment that includes an at-grade intersection at FM 1626, an overpass at Bliss Spillar Road, and an interchange at MoPac. It was built within existing TxDOT right-of-way with support from TxDOT, as well as Travis and Hays counties.

The roadway improves mobility in the rapidly growing area of northern Hays and southern Travis counties. It includes a continuous shared use path along the entire length of the corridor, which complements the regional Violet Crown Trail. The shared use path features a shaded "Hill Country Classroom," where cyclists and pedestrians can rest while viewing wayfinding and interpretive signage.

It is through the Mobility Authority's efforts to balance the need for infrastructure improvements and congestion management with its commitment to environmental stewardship, that this project became an industry-leading model for environmental compliance.

Construction and permanent Best Management Practices (BMPs), observation, on-site compliance monitoring, and other project elements ensured

protection of the sensitive Edwards Aquifer Recharge Zone through 98 percent removal of the increase in total suspended solids, going above and beyond the 80 percent requirement by the Texas Commission on Environmental Quality (TCEQ).

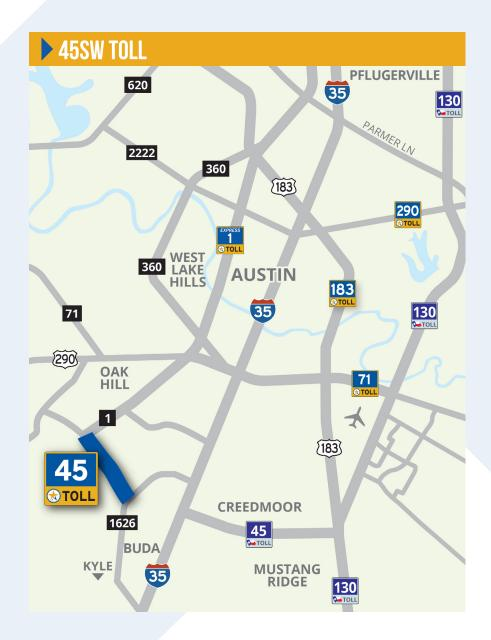
2023 PROGRESS

 During 2023, weekday transactions on 45SW Toll (through November) averaged 35,488.

SCHEDULE OF ACTIVITIES ANTICIPATED FOR 2024

• No major activities are planned at this time.

Total Project Cost:	\$108,920,000	
SHF Loan:	\$60,000,000	
Travis County:	\$15,000,000	
Hays County:	\$5,000,000	
TxDOT/CAMPO:	\$28,920,000	
FUNDING SOURCES & AMOUNTS		





The 183 South Project transformed an 8-mile section of US 183 between US 290 and SH 71 into a new facility built for tolled and non-tolled travel. The project tripled the corridor's previous capacity, adding three tolled lanes and up to three non-tolled general-purpose lanes in each direction. Phase I of the project opened in 2019 and Phase Il fully opened to traffic in early 2021, offering greater mobility for all users of the corridor.

Aesthetic enhancements were a major project component and are visible in the unique design of the bridges, walls, and other features. The project also included amenities for active transportation users, such as continuous bicycle lanes, a shared use path, sidewalks, four pedestrian bridges, and two major trailheads.

The sustainability of the project design has been certified from a reputable third-party entity — the Greenroads Foundation. In addition, the project team partnered with the non-profit group TreeFolks to hold community tree-planting and educational tree identification events in support of their mission to expand the tree canopy in Central Texas.

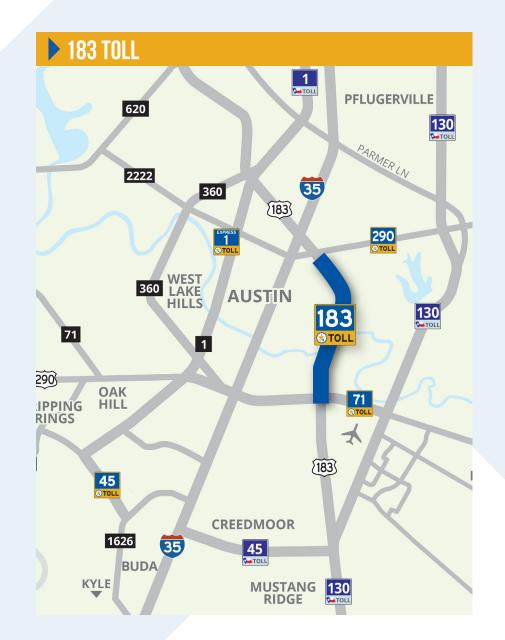
2023 PROGRESS

- During 2023, weekday transactions on 183 Toll (through November) averaged 142,667.
- Interpretive signage along the Shared Use Path was installed.

SCHEDULE OF ACTIVITIES ANTICIPATED FOR 2024

• No major activities are planned at this time.

FUNDING SOURCES & AMOUNTS	
TxDOT/CAMPO (Category 2):\$102,000,000	
TxDOT/CAMPO (Category 7): \$18,300,000	
TxDOT/CAMPO (Category 12):\$26,100,000	
SIB/SHF Loan: \$60,000,000	
TIFIA Loan:\$282,200,000	
Toll Revenue Bonds:\$254,300,000	
Total Project Cost:\$742,900,000	







With unprecedented growth in Cedar Park, Leander, and Liberty Hill, traffic volumes along US 183 north of Hero Way are projected to increase by 183 percent by 2042. The Mobility Authority is extending the existing 183A Toll Road 5.3 miles northward from Hero Way to north of SH 29 in Liberty Hill. Together with the associated access ramps, frontage road improvements and transitions, the overall project length will be approximately 6.6 miles. Constructing this third phase of 183A Toll will satisfy the demand for additional capacity while improving safety and mobility for residents and commuters.

The new capacity is being constructed primarily within the median of the existing US 183/183A corridor, with two tolled lanes in each direction and plans to add a third in the future. A parallel shared use path will be constructed from Hero Way to Seward Junction Loop.

2023 PROGRESS

- Bridge drilled shaft foundations, concrete columns and caps, beam placements, and deck placements have continued to advance project-wide including the bridges at State Highway 29.
- Roadway excavation continues project-wide, and embankment efforts and paving for portions of the new mainlanes is underway.
- Paving of the new frontage roads near the northern project limit is largely complete with the

- northbound direction carrying traffic.
- All utility relocations were completed. Drainage system installation and underground ITS ductwork continue throughout the project limits.
- Retaining wall construction has continued and is complete in several locations.
- Neighborhood wall construction is nearly complete with only the final aesthetic treatments remaining.
- Electrical services have been installed projectwide along with various roadway illumination poles.

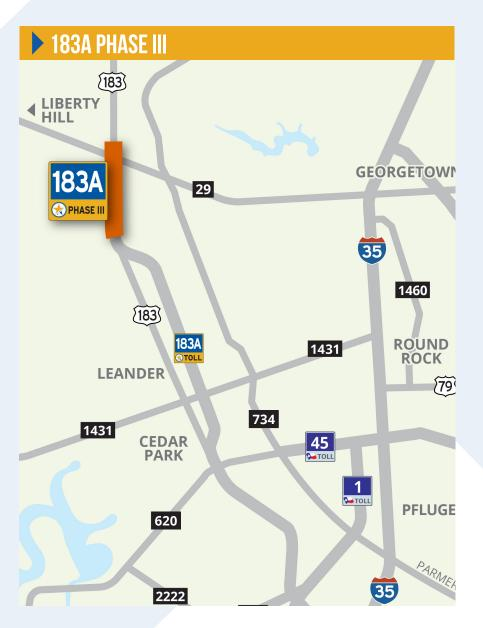
SCHEDULE OF ACTIVITIES ANTICIPATED FOR 2024

- Efforts will continue for all elements of construction project-wide including:
 - Completion of bridge work at SH 29.
 - Advancing bridges along the project-limits, including the pedestrian bridge over the river.
 - The completion of drainage systems, water quality ponds, and installation of sign structures.
 - Completion of retaining walls.
 - Excavation, embankment, and roadway paving work is expected to be completed.
 - Commencement of landscaping and hardscaping installation activities.
 - Paving of the Shared Use Path.
- Surface overlay for the existing frontage roads.
- Tolling equipment installation and testing.

FINANCIALS

Subordinate Lien Bond Anticipation Notes (BANS):	\$110,880,000	
Senior Lien Bonds:	\$148,120,000	
TIFIA:	\$106,710,000 *	
FUNDING SOURCES & AMOUNTS		

* It is anticipated that the TIFIA loan would refund all or a portion of the Subordinate Lien BANS.





The 183 North Mobility Project will add two variably priced tolled express lanes in each direction along a 9-mile stretch of US 183 between MoPac and SH 45/RM 620 in northwest Austin. The project will also widen the highway to bring the total number of non-tolled generalpurpose lanes to four in each direction where only three currently exist along northbound and southbound US

In addition, the project will construct an express lane direct connector between the future US 183 express lanes and the existing MoPac Express Lane. Other improvements include two new shared use path segments near Pond Springs Drive, new sidewalks, and new cross-street connections for bicyclists and pedestrians, and other operational improvements. Additionally, the project will include a collectordistributor road extending from the express lane direct connector along the southbound MoPac generalpurpose lanes and frontage road to just south of Far West Boulevard.

2023 PROGRESS

• Bridge substructure work (drilled shafts, columns, and caps) have progressed on all bridge structures along US 183 and at the direct connector at MoPac.

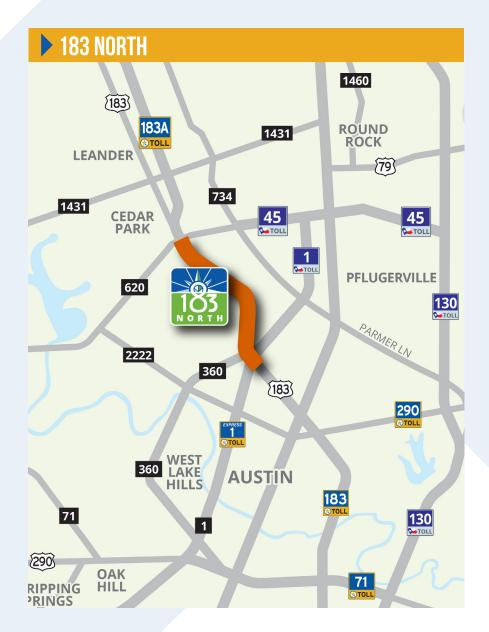
- Bridge superstructure (beams, deck panels, and concrete bridge decks) have progressed on bridges at Anderson Mill Road, McNeil Drive, Duval Road, and Balcones Woods Drive.
- Utility adjustments continue throughout the project.
- Median pavement work continues (asphalt bond breaker and concrete pavement).
- Driveway and sidewalk construction continues.
- Installation of storm drain structures continues.
- Retaining wall erection commenced.

SCHEDULE OF ACTIVITIES ANTICIPATED FOR 2024

- The following construction activities are expected to commence:
 - Retaining wall construction.
 - Bridge column, cap, beams and bridge deck construction.
- Pavement widening activities for express lanes in the median of US 183.
- Frontage road reconstruction.
- Utility adjustments.
- Retaining wall work and roadway construction on MoPac.
- Work on surface ponds and existing vaults.

FUNDING SOURCES & AMOUNTS			
TxDOT/CAMPO (Category 7):	\$7,200,000		
TxDOT Administered FHWA Funding:	\$120,000,000		
Toll Revenue Bonds:	\$234,510,000		
Subordinate Lien Bond Anticipation Notes (BANS):	\$244,185,000		
TIFIA:	\$250,290,000 *		
Total Project Cost:	\$612,000,000		

^{*}It is anticipated that the TIFIA loan would refund all or a portion of the Subordinate Lien BANS.





The southbound MoPac corridor near Barton Skyway in Austin is plagued by significant congestion issues. Improvements are needed to help alleviate the consistent bottleneck from traffic merging onto southbound MoPac at the Barton Skyway and Bee Caves Road entrance ramps. Current conditions cause backups to the Winsted Lane and Enfield Road entrance ramps and beyond. Proposed non-tolled improvements include adding pavement for auxiliary and merge lanes on southbound MoPac at the Bee Caves Road and Barton Skyway entrance ramps. This will alleviate congestion at Winsted Lane, Enfield Road, Bee Caves Road, and Barton Skyway, and improve travel time throughout the corridor.

2023 PROGRESS

- The Mobility Authority issued the construction Full Notice to Proceed.
- Construction began in February 2023.
- The existing digital message sign and illumination poles have been relocated.
- Storm drainage system adjustments have been completed.
- Asphalt pavement widening to the outside has advanced from the Bee Caves Entrance Ramp to the Loop 360 underpass.

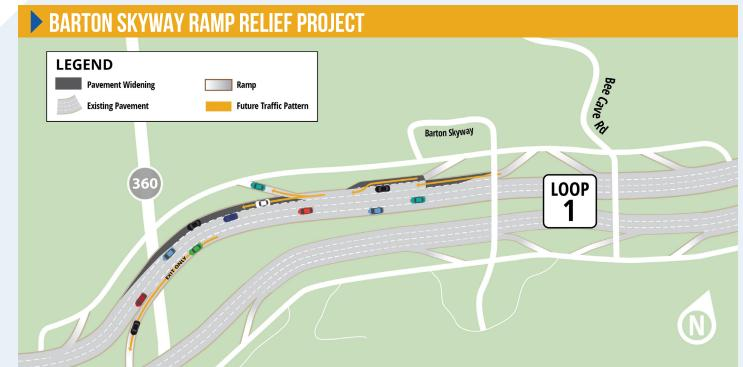
SCHEDULE OF ACTIVITIES ANTICIPATED FOR 2024

- The final full width asphalt overlay will be placed.
- Final pavement markings and signage will be installed in early 2024.
- The Mobility Authority anticipates completion of construction in early 2024.

FINANCIALS

FUNDING SOURCES & AMOUNTS

Cental Texas Regional Mobility Authority:\$10,000,000 **Total Project Cost:\$10,000,000**







The MoPac Expressway (Loop 1) south of Cesar Chavez Street is a vital artery providing a critical link to downtown Austin and other major highways such as Loop 360, US 290, and 45SW Toll. Consistently ranked as one of the most congested roadways in Texas (Texas A&M Transportation Institute, 2020), MoPac attracts up to 179,000 cars and trucks per day.

The Environmental Assessment is being prepared by the Mobility Authority with oversight by TxDOT. The Express Lane(s) Alternative, which proposes to add one or two variably priced express lanes in both directions along approximately 8 miles from Cesar Chavez Street to Slaughter Lane, was selected as the Recommended Build Alternative after Open House No. 2 in 2014.

2023 PROGRESS

• The project team continued updating the traffic modeling to the CAMPO 2045 model.

SCHEDULE OF ACTIVITIES ANTICIPATED FOR 2024

- The project team will share results of the updated traffic forecast modeling to the CAMPO 2045 Regional Transportation Plan with the public.
- The project team will continue work on the Draft Environmental Assessments and related technical reports.

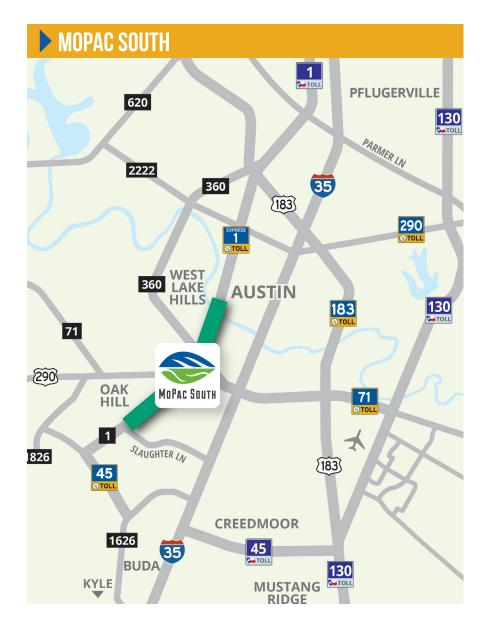
FINANCIALS

FUNDING SOURCES & AMOUNTS

TxDOT/CAMPO (Category 3):\$16,500,000

To Be Determined:.....\$808,500,000 *

Total Project Cost:..... \$825,000,000 *



^{*}Based on 2019 cost estimate; estimate to be updated.



In response to increasing traffic numbers and growth in Cedar Park and Leander, the Mobility Authority will study the addition of a fourth lane to the 183A Toll between FM 620 and Hero Way.

A Categorical Exclusion (CE) will be prepared with oversight by TxDOT for a potential fourth lane to be constructed in the median of the existing roadway at a later date.

2023 PROGRESS

• The project team began coordination for the Categorical Exclusion

SCHEDULE OF ACTIVITIES ANTICIPATED FOR 2024

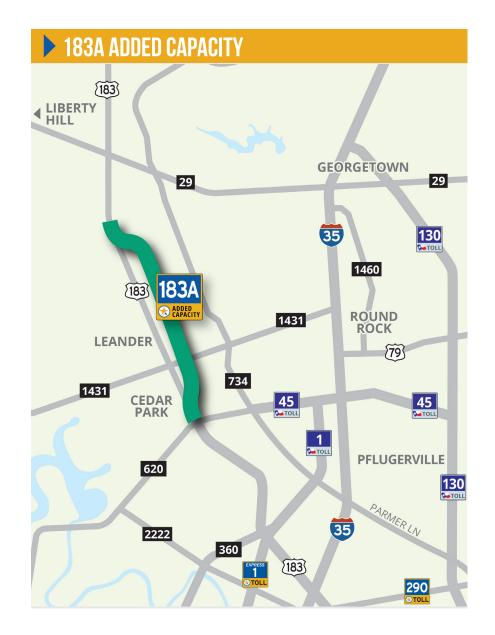
• The project team will continue the study.

FINANCIALS

FUNDING SOURCES & AMOUNTS

Total Project Cost:.....\$225,000,000 *

* Preliminary cost estimate upon beginning study; estimate to be refined as study progresses.





The Mobility Authority is expediting delivery of several projects in Travis County's Capital Improvement Program. This innovative partnership leverages the Mobility Authority's unique organizational structure to develop and construct the projects on an accelerated timeline, with the County providing the funding, operation, and maintenance of the non-tolled facilities. These projects will address drainage and roadway safety concerns while facilitating bicycle and pedestrian movement.

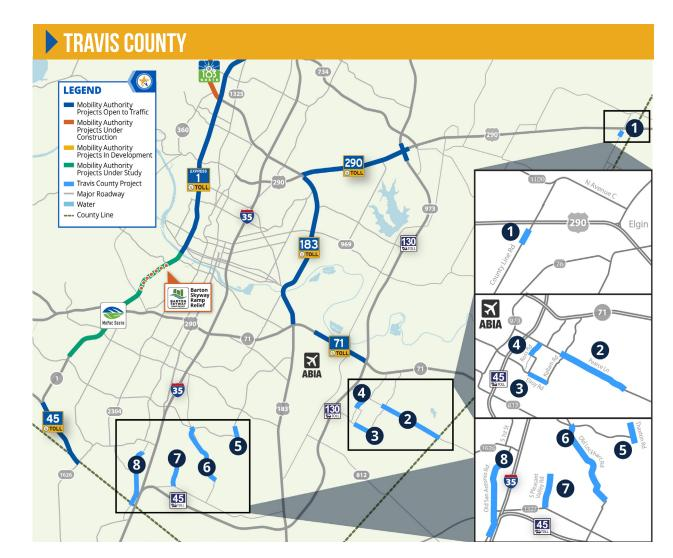
Project	Phase	Description	2023 Progress	2024 Activities
County Line Road	Development	The culvert on County Line Road at Elm Creek will be replaced. This reconstruction will address stream crossing drainage concerns by replacing the current undersized culvert and adjacent structures.	Construction contract awarded	Construction begins
Pearce Lane	Development	A 3.25-mile section of Pearce Lane from west of Kellam Road to east of Wolf Lane will be reconstructed from the existing two-lane road to a four-lane divided road with bike lanes and sidewalks.	90% design plans in development	ROW and utility relocationsBid documents and project letting

Project	Phase	Description	2023 Progress	2024 Activities
Elroy Road	Open to Traffic	A 1.12-mile section of Elroy Road from McAngus Road to Kellam Road was reconstructed from a two-lane road to a five-lane road with a continuous center turn lane, bike lanes, and sidewalks.	N/A	N/A
Ross Road	Development	A 0.8-mile section of Ross Road from Pearce Lane to Heine Farm Road is currently serving as a two-lane road for commuter and school traffic. The project will widen the existing road to a three-lane road with bicycle and pedestrian facilities.	 Finalizing joint-bid waterline with Austin Water Utility and final plans ROW acquisitions and revisions Utility relocations 	Bid documents and project letting
Thaxton Road	Development	A 0.71-mile section of Thaxton Road from McKinney Falls Parkway to Sassman Road will be reconstructed from the existing two-lane road to a four-lane divided road with a continuous center turn lane, bike lanes and sidewalks.	 ROW and utility relocations cleared County Permit received Complete plans 	 Acquire additional grading easement from adjacent developer Project letting and construction
Old Lockhart Road	Development	A 1.7-mile section of Old Lockhart Road from Capitol View Drive to Thaxton Road will have shoulders added in both directions.	 100% design plans complete Complete ENV including archaeological shovel testing Acquiring ROW 	Bid documents and project letting
South Pleasant Valley Road	Development	A 2.5-mile section of Bradshaw Road and Turnersville Road will be reconstructed as South Pleasant Valley Road from River Plantation Drive to SH 45 from existing two-lane roads to a four- lane divided road with bike lanes and sidewalks.	 60% design plans submitted Executing ILA with TxDOT to review/ issue finding on NEPA environmental study 	 Continue advancing environmental process ROW and utility relocations
Old San Antonio Road	Development	A 2.1-mile section of Old San Antonio Road from FM 1626 to Puryear Road will have shoul- ders added in both directions.	Construction Contract awarded	Construction begins

34 CENTRAL TEXAS REGIONAL MOBILITY AUTHORITY 2023 TEXAS TRANSPORTATION COMMISSION PROJECT REPORT 35



County Line Road:	\$7,100,000
Pearce Lane:	\$27,000,000
Elroy Road:	\$25,900,000
Ross Road:	\$6,200,000
Thaxton Road:	\$7,930,000
Old Lockhart Road:	\$6,200,000
South Pleasant Valley Road:	\$12,600,000
Old San Antonio Road:	\$7,500,000
Total Project Cost:	\$100.430.000





CENTRAL TEXAS REGIONAL MOBILITY AUTHORITY

3300 North IH-35, Suite 300 Austin, TX 78705

MobilityAuthority.com